

Asset Information @ Unison in a

116,000 + customer service connections

600,000 + asset records

- this will grow with the introduction of LV Linear Assets in Q1 2024

5,500km Overhead Network Length

3,800km Underground Network Length

Asset Information – 10 people We Manage

- Network Model
- Asset Registers & hierarchy
- ADMS data integrity
- Data Quality
- Spatial Analysis for the Business
- Continuous Improvement (Asset Information)
- Centralines Management contract













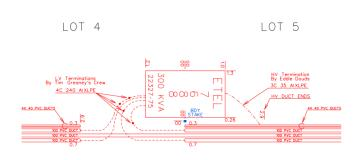
Aging equipment

- integration issues
- not efficient with supply of information
- Generally users require a good amount of knowledge to troubleshoot

Cloud based solutions

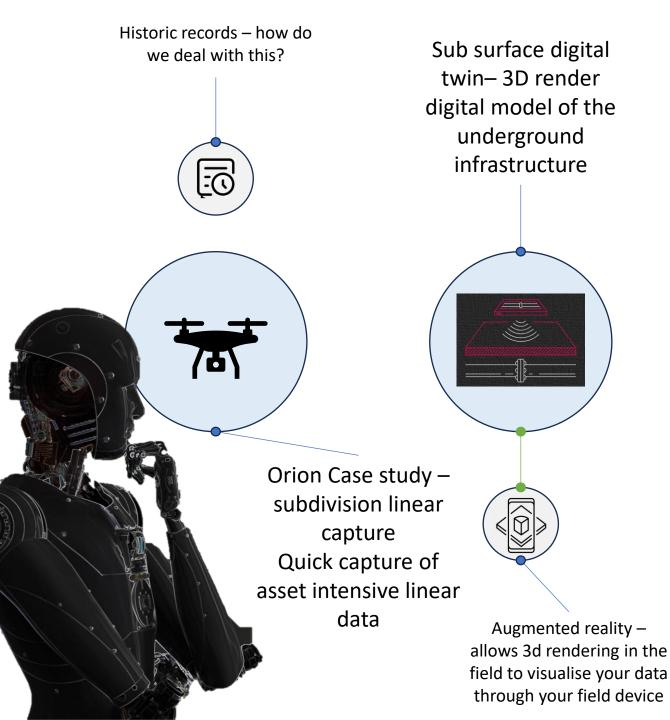
- no integration issues
- information directly uploaded to cloud, no user download process required
- cloud based post processing, eliminates user touchpoint again
- FME solution through Trimble connect to process GPS automatically into enterprise GIS






7688

Howard Street



Incremental Lidar capture to maintain corporate Lidar dataset



Geo spatial enterprise system which can maintain core operational activities but also provides functions that will produce quality analytics, 3D modelling

Fully integrated field solution that allows
Network connectivity updates, spatial location updates integrated with business enterprise systems

