Aerial Line Survey Data Developments and Applications

August 2017













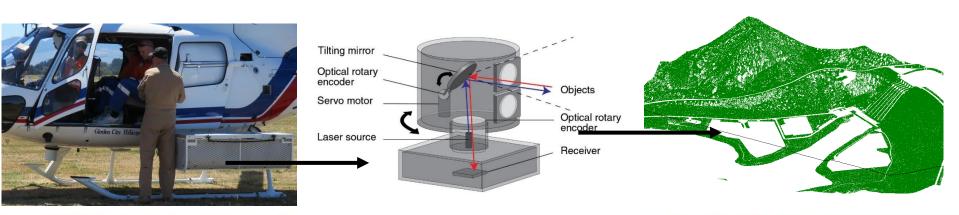
Contents

- What does Transpower's Aerial Line Survey data look like?
- How has the data improved over time?
- What is the value of the data set to Transpower?

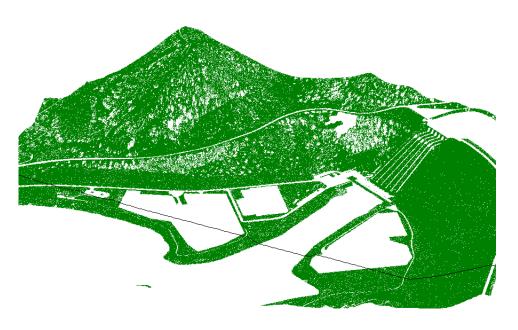


Aerial Line Survey Overview

- Aerial Line Surveying is a way to collect highly accurate topographical and asset data
- Transpower uses LiDAR Light Imaging Detection and Ranging from a helicopter



Benmore



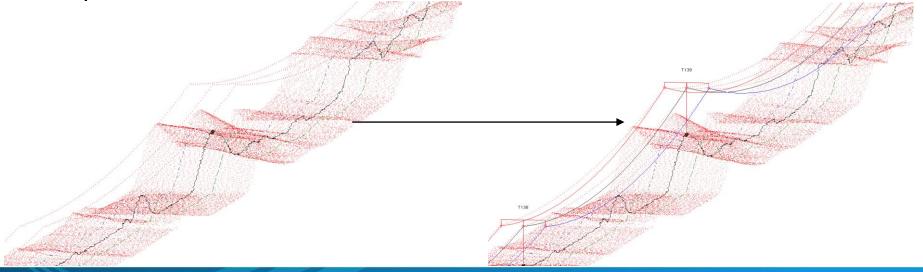


What the final product looks like

A point cloud is good for measuring between points

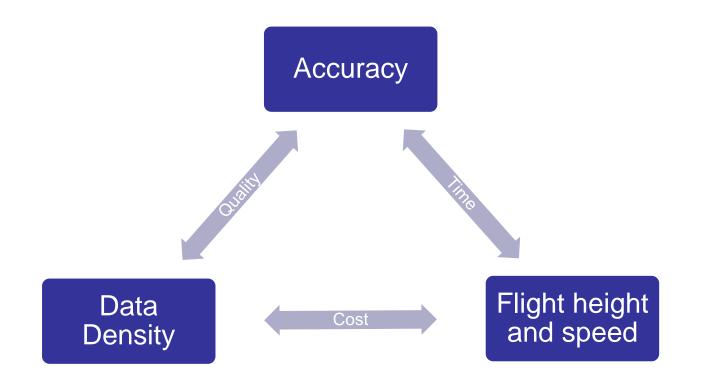
Transmission line assets are dynamic so a working model is

required



Contents

- What does Transpower's Aerial Line Survey data look like?
- How has the data improved over time?
- What is the value of the data set to Transpower?

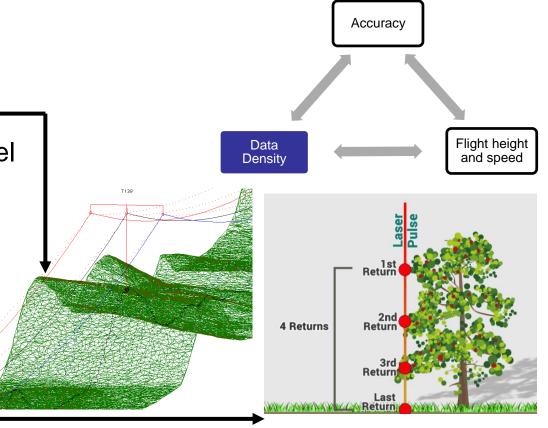


Transpower requirements:

- 14 points / m² minimum
- Approximately 1.5GB per TIN -
- Approximately 2.5GB per model

Technology improvements:

- Greater power
- Multiple pulse tracking
- Multiple receivers



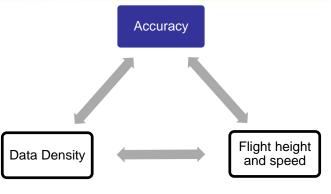
Transpower requirements:

 +/-75mm relative accuracy of 2 points within 1km

Direct technology improvements:

- Internal Measurement Unitmilitary grade
- Direct conductor temperature measurement
- Post processing







Indirect technology improvements:

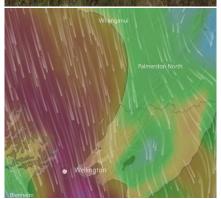
- NIWA weather models
- Global Navigational Satellite System
 - GPS
 - GLONASS

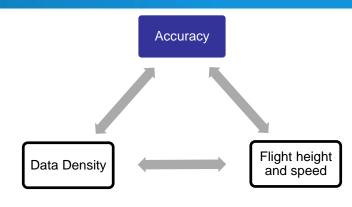
Other considerations:

- Wind effects
 - Direct increase in accuracy with increased wind







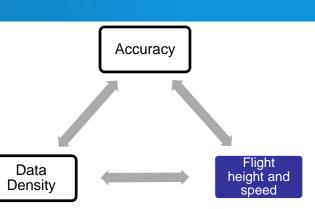






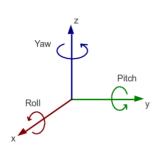
Wind effects

- Direct decrease in accuracy with increased wind
- Indirect increase in accuracy with increased wind due to advanced IMU



Pilot skill with sub-optimal aeronautics

- 50km/h +
- No banked turns
- Re-calibration of IMU
- No relative yaw





Contents

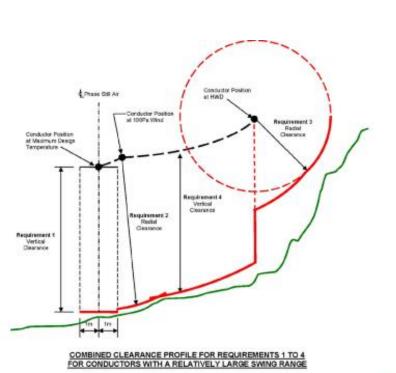
- What does Transpower's Aerial Line Survey data look like?
- How has the data improved over time?
- What is the value of the data set to Transpower?

ALS data uses


- Line and substation design
- Line and substation constructability assessments
- Clearance checks to ECP 34 Statutory clearance requirements
- 3rd party requests
- Corridor management
- Line resilience investigation
- Vegetation management



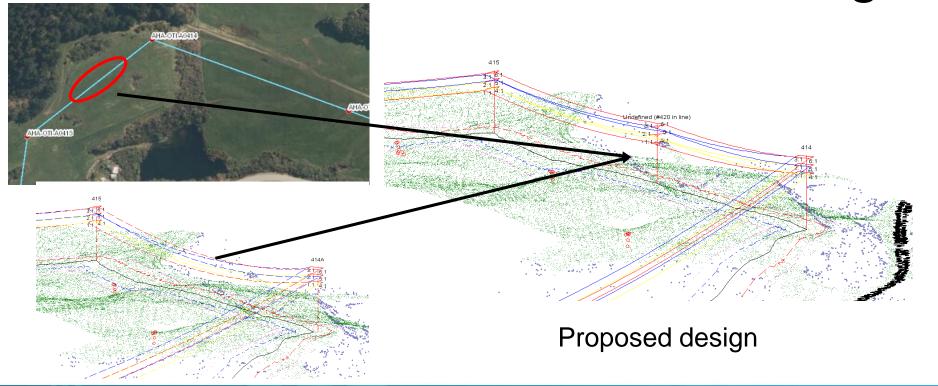
Underclearance Violations



- Fleet can be cheeked quickly
- Dynamic system



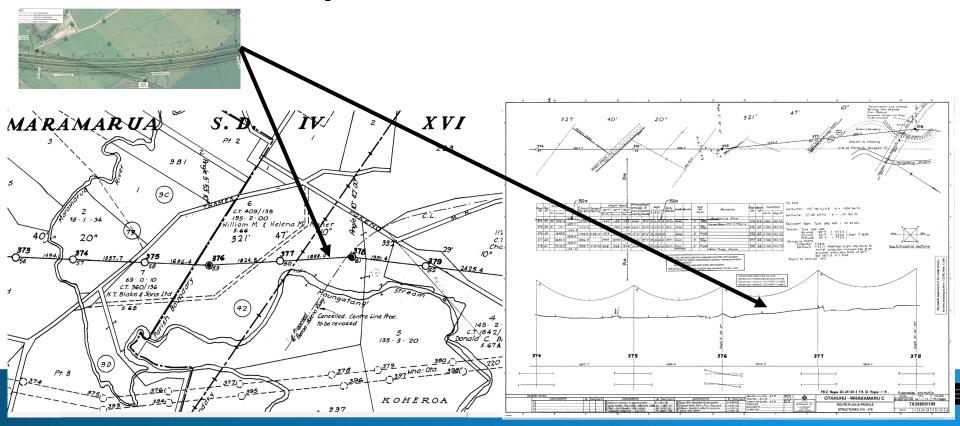
Underclearance violation design



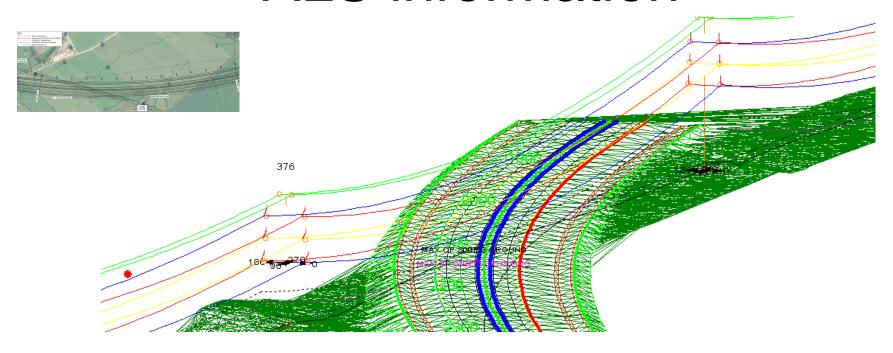
3rd party project clearance checks



Transpower information



ALS information



Questions?